



HBMCI's REPORT

FOR 2017

PIRAEUS - JANUARY 2018



HBMCI's REPORT FOR 2017

CONTENTS

CONTENTS	1
PROLOGUE	2
SUMMARY	2
HBMCI's STATISTICS FOR THE YEAR 2017	3
OVERVIEW OF CASUALTY REPORTS MADE TO HBMCI IN 2017	3
CASUALTIES REPORTED TO HBMCI IN 2017	3
CATEGORIES OF VERY SERIOUS MARINE ACCIDENTS FOR 2017	4
CATEGORIES OF SERIOUS MARINE ACCIDENTS FOR 2017	4
CATEGORIES OF MARINE ACCIDENTS FOR 2017	5
CATEGORIES OF MARINE INCIDENTS FOR 2017	5
OVERVIEW OF ACCIDENTS FROM 2013 UNTIL 2017	6
TOTAL NUMBER OF MARINE ACCIDENTS & INCIDENTS	6
CATEGORIES OF MARINE ACCIDENTS PER YEAR	6
TOTAL NUMBER OF MARINE ACCIDENTS & INCIDENTS	7
TOTAL NUMBER OF MECHANICAL FAILURES PER YEAR	7
MARINE ACCIDENTS (except very serious) worldwide	12
VERY SERIOUS MARINE ACCIDENTS Worldwide	13
MARINE ACCIDENTS (except very serious) in European territory	
VERY SERIOUS MARINE ACCIDENTS in European territory	15
MARINE ACCIDENTS (except very serious) in Greek territory	16
VERY SERIOUS MARINE ACCIDENTS in Greek territory	17
INVESTIGATIONS' PROGRESS	18
INVESTIGATIONS' PROGRESS (2013)	18
INVESTIGATIONS' PROGRESS (2014)	22
INVESTIGATIONS' PROGRESS (2015)	25
INVESTIGATIONS' PROGRESS (2016)	29
INVESTIGATIONS' PROGRESS (2017)	31
HBMCI's CASUALTY INVESTIGATION STATISTICS	33
SAFETY RECOMMENDATIONS ISSUED	34

1



2

PROLOGUE

The Hellenic Bureau of Marine Casualties Investigation (HBMCI) was established by Law 4033/2011 (Government Gazette 264 A'/ 22 December 2011), within the scope of enforcement of the European Directive 2009/18/EC.

HBMCI conducts technical investigations after marine casualties or marine incidents with main task, through the analysis of the considered incident, to identify the contributing factors that led to it, to draw conclusions and to issue safety recommendations to the parties involved in the marine casualty, aiming to prevent or avoid future marine accidents.

The purpose of investigating marine casualties and incidents is not the setting or apportioning of blame or liability.

This report contains data regarding the marine accidents which were reported to HBMCI at late 2012, 2013, 2014, 2015, 2016 and 2017 (until 31-12-2017).

SUMMARY

The statistics which are shown in this report on pages from 03 up to 07 are related to the casualty reports that have been made to HBMCI from 01-01-2013 until 31-12-2017.

The following table, on pages from 08 up to 11 groups the reported casualties according to their severity, the type of ship and the place onboard where they occurred.

In the following pages, from page 12 up to page 17 there is a depiction of the marine accidents and the very serious marine accidents which have been recorded to the European Marine Casualty Information Platform (EMCIP), up to 31-12-2017.

After these statistics, there are tables on pages from 18 up to 32 which show the progress of each investigation which has been commenced by our Bureau. The tables contain a brief summary for each investigated incident and show schematically the stage which has already been completed for each investigation, in a self-explanatory way.

On page 33, there is an overview of HBMCI's Casualty Investigation Statistics, regarding the type of ship and the ship's Flag, for the investigations that have been commenced by our Bureau.

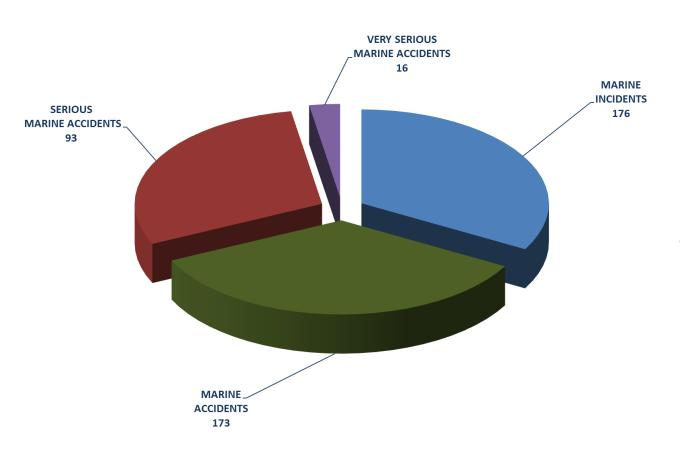
At the final part of the report, on pages 34-35 there are two charts showing the Safety Recommendations issued by HBMCI per year and per addressee.



HBMCI's STATISTICS FOR THE YEAR 2017

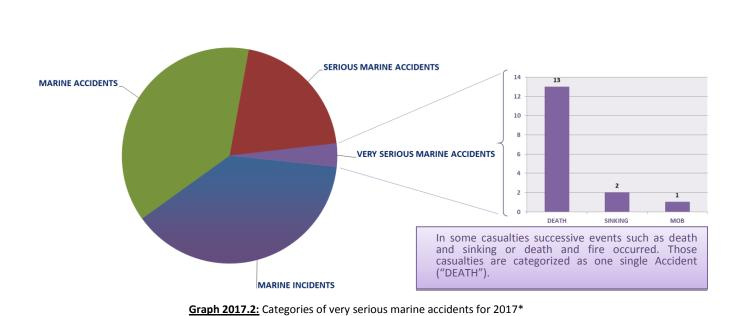
OVERVIEW OF CASUALTY REPORTS MADE TO HBMCI IN 2017¹

CASUALTIES REPORTED TO HBMCI IN 2017



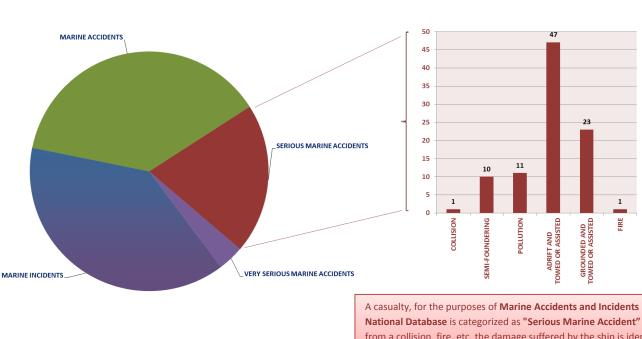
Graph 2017.1: Casualties reported to HBMCI in 2017





CATEGORIES OF VERY SERIOUS MARINE ACCIDENTS FOR 2017

*Important notice: The number of very serious casualties concerning loss of life is under constant review, because in cases where the reasons of death prove to be clearly pathologic (after the post-mortem report is issued), the relevant occurrences will be extracted from the scope of HBMCI.



CATEGORIES OF SERIOUS MARINE ACCIDENTS FOR 2017

National Database is categorized as "Serious Marine Accident" when from a collision, fire, etc. the damage suffered by the ship is identified or perceived as "EXTENDED" and the ship is rendered Unseaworthy.

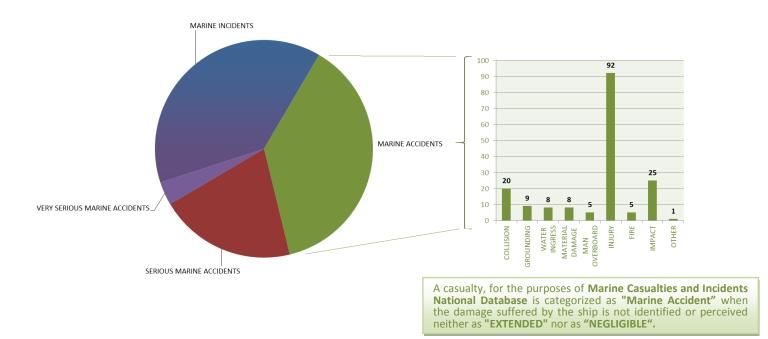


4

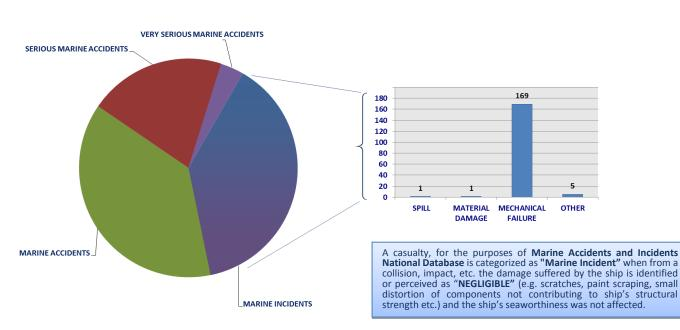


5

CATEGORIES OF MARINE ACCIDENTS FOR 2017



Graph 2017.4: Categories of marine accidents for 2017



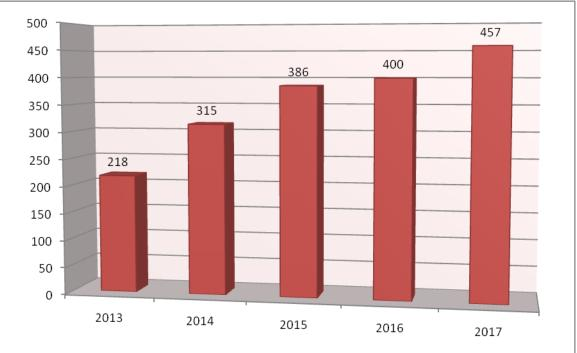
CATEGORIES OF MARINE INCIDENTS FOR 2017

Graph 2017.5: Categories of marine incidents for 2017

¹Classification in accordance with the definitions contained in the IMO Code for the Investigation of Marine Casualties and Incidents, as set out in paragraph A' of Annex II of Law 4033 / 2011 (A' 264)

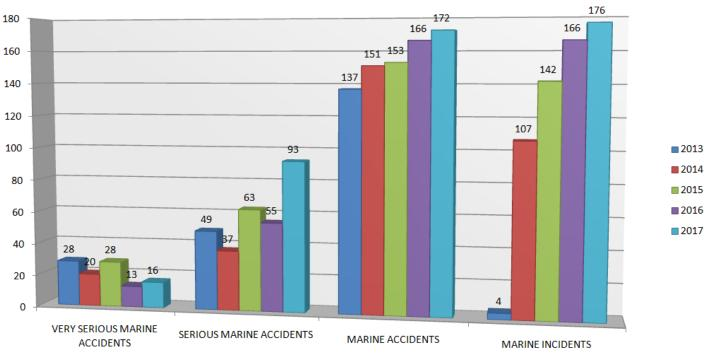


OVERVIEW OF ACCIDENTS FROM 2013 UNTIL 2017



TOTAL NUMBER OF MARINE ACCIDENTS & INCIDENTS

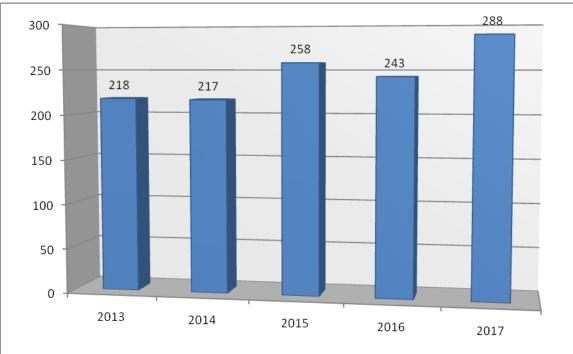
<u>Graph 2013-2017.1:</u> Total Number of Marine Accidents & Incidents* per year (*Mechanical Failures have been included in the total Incidents' number)



CATEGORIES OF MARINE ACCIDENTS PER YEAR

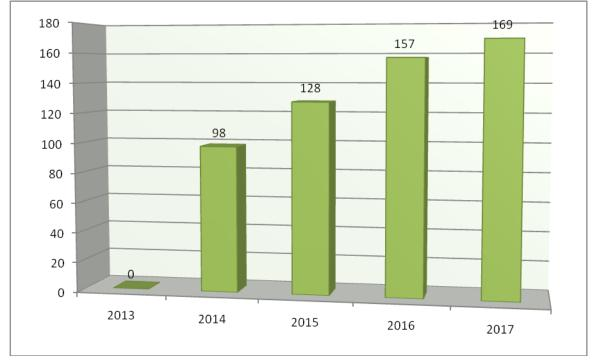
<u>Graph 2013-2017.2:</u> Marine Accidents & Incidents* per year (*Mechanical Failures have been included in the total Incidents' number) 6





TOTAL NUMBER OF MARINE ACCIDENTS & INCIDENTS

<u>Graph 2013-2017.3</u>: Total Number of Marine Accidents & Incidents* per year (*Mechanical Failures have NOT been included in the total Incidents' number)



TOTAL NUMBER OF MECHANICAL FAILURES PER YEAR

Graph 2013-2017.4: Total Number of Mechanical Failures per year (there were no records available for 2013)



CASUALTIES AS PER TYPE OF SHIP / PLACE ON BOARD

	Source: EMCIP stats for HBMC	I as Investigat	ion Body or	Interested Au	Ithority				
<u>NOTES:</u>	*Casualty may refer to damage * Time period extends from 01 - * One occurrence may include of * Casualty severity derives from	01-2011 to 3 1 casualties in m	1 -12-2017 . Nore than on		tion, etc.				
Ship / craft	Place on board	Number of	tions.	Casualty severity					
type		casualties	Very serious	Serious	Less serious	Marine incident			
	Accommodation (other spaces)	1				1			
	Aft peak tank	0							
	Aloft	1	1						
	Ashore	2		1	1				
	Ballast tank	0							
	Bathroom, shower, toilet	1			1				
	Boat deck	32		7	7	18			
	Boiler room	3		1	1	1			
	Bridge	6		1		5			
	Bridge deck	27	1	2		24			
	Bulbous	12	1	6	5				
	Bunker tank	0							
	Cabin space - crew	6		3	1	2			
Contraction of the second	Cargo & tank areas - Aft peak tank	1			1				
	Cargo & tank areas - Ballast tank	20	2	7	8	3			
Cargo ship (all types)	Cargo & tank areas - Bunker tank	8	1	4	1	2			
	Cargo & tank areas - Cargo hold	44	7	11	4	22			
	Cargo & tank areas - Cargo tank	10		6		4			
	Chain locker	9		2	1	6			
	Closed deck cargo space	4	1		1	2			
	Cofferdam/void space	1		1					
	Compressor room	1		1					
	Corridor	1			1				
	Engine room/ control room/ space	219	7	71	105	36			
	Forecastle/Forecastle deck	17	1	1	4	11			
	Forepeak tank	14	3	6	1	4			



type casualties Very serious Serious Less perious Marine incident Freeboard deck 11 3 1 7 1 13 Galley spaces/mess room/day room 14 1 1 13 1 Gangway 11 1 2 8 1 2 1 Cargo ships (al type) 3 1 3 3 26 1 2 3 1 Open deck cargo space 33 1 3 3 26 36 93 7 Open deck cargo space 14 1 4 9 7 3 7 Propeller/rudder/thruster 12 2 7 3 7 1 <t< th=""><th>Ship / craft</th><th>Place on board</th><th>Number</th><th></th><th>Casualty</th><th>severity</th><th></th></t<>	Ship / craft	Place on board	Number		Casualty	severity		
Freeboard deck11317Galey spaces/mess room/day room141113Gangway11128Keel3126Laundry3-12Open deck cargo space3313326Other space2226369387Over side14149-Poop deck10-235Propeller/rudder/thruster12273-Pop deck10-2111Stairs/Jadders33-66819Stairs/Jadders33-6819-Stairs/Jadders111-Whelhouse1-1-1-Vehicle cargo space211-1-Workshop / stores11Boiler room01Bulbous5122-1Bulbous5122Boiler room0Bulbous5122Bulbous5122 <td< th=""><th>type</th><th>Place on board</th><th>of casualties</th><th></th><th>Serious</th><th></th><th></th></td<>	type	Place on board	of casualties		Serious			
rom 14 1 1 13 Gangway 11 1 2 8 Keel 3 1 2 7 Laundry 3 1 3 3 26 Open deck cargo space 33 1 3 3 26 Other space 222 6 36 93 87 Open deck cargo space 14 1 4 9 7 Propeler/rudder/thruster 12 2 7 3 7 Propeler/rudder/thruster 12 2 7 3 7 Stairs/ladders 3 6 8 19 1 Steering gear room 4 1 1 1 1 Whelhouse 1 1 1 1 1 Workshop / stores 1 1 1 1 1 Workshop / stores 1 2 2 1 1 Boiler room		Freeboard deck	11		3			
Gangway 11 1 2 8 Keel 3 1 2 - - Laundry 3 1 2 - - Open deck cargo space 33 1 3 3 26 Other space 222 6 36 93 87 Over side 14 1 4 9 - Poop deck 10 2 3 5 - Propeller/rudder/thruster 12 2 7 3 - Slop/residues tank 3 1 2 - 1 Stering gear room 4 - 2 2 2 Superstructure deck 1 - 1 - 1 Vehicle cargo space 1 1 - 1 - Superstructure deck 1 - 1 - 1 Werkshop / stores 1 - 1 - 1			14			1	13	
Keel 3 1 2 ///> Laundry 3 - 1 2 Open deck cargo space 33 1 3 3 26 Other space 222 6 36 93 87 Over side 14 1 4 9 - Poop deck 10 2 3 5 Propeller/tudder/thruster 12 2 7 3 Propeller/tudder/thruster 12 2 7 3 Stairs/Jadders 33 6 8 19 Steering gear noom 4 - 2 2 Wheelhouse 1 - 1 - Vehicle cargo space 2 1 1 - Wheelhouse 1 - 1 - Wheelhouse 1 - 1 - Boat deck 7 3 4 - Boiler room 0 - <td></td> <td></td> <td>11</td> <td></td> <td>1</td> <td>2</td> <td>Q</td>			11		1	2	Q	
Image: series Image:				1		2	0	
Open deck cargo space 33 1 3 3 26 Other space 222 6 36 93 87 Over side 14 1 4 9 Pape deck 10 2 3 5 Propeller/rudder/thruster 12 2 7 3 - 1 1 1 1 1 1 1 5 5 7 3 - 1 <td></td> <td></td> <td></td> <td></td> <td></td> <td>1</td> <td>2</td>						1	2	
Ship Cargo ships (all types) Other space 222 6 36 93 87 Cargo ships (all types) Poop deck 10 2 3 5 Propeller/rudder/thruster 12 2 7 3				1	3		26	
Cargo ships (all type) Over side 14 1 4 9	Contraction of the second						87	
Propeller/rudder/thruster 12 2 7 3 Cargo ships (all types) Pump room 4 2 1 1 Slop/residues tank 3 1 2 1 1 Stairs/ladders 33 6 8 19 Steering gear room 4 2 2 2 Superstructure deck 1 - 1 1 Vehicle cargo space 2 1 1 - 1 Wheelhouse 1 - 1 1 - 1 Workshop / stores 1 - 1 1 - 1 Boat deck 7 3 4 5 - 1 - Bulbous 5 1 2 2 - - - Bulbous 5 1 2 2 - - - Bulbous 5 1 2 2 - - -		-	14	1	4	9		
Box Pump room 4 2 1 1 Slop/residues tank 3 1 2 - - Slop/residues tank 3 6 8 19 - - Steering gear room 4 2 2 - 1 - 1 Vehicle cargo space 2 1 1 - 1 - - 1 Wheelhouse 1 - 1 - 1 - - 1 - - 1 - - 1 - - 1 - - - - 1 - - 1 -		Poop deck	10		2	3	5	
(all types) Pump room 4 2 1 1 Slop/residues tank 3 1 2 1 Stairs/ladders 33 6 8 19 Steering gear room 4 2 2 2 Superstructure deck 1 1 1 1 Wehelhouse 1 1 1 1 1 Wheelhouse 1 1 1 1 1 1 Ship / craft type Place on board of casualties Very serious Serious Less serious Marine incident Boat deck 7 3 4 1 1 1 Boiler room 0 1 2 2 1 Bulbous 5 1 2 2 2 Bulbous 5 1 2 2 1 1 Cabin space - crew 2 2 2 1 1 1 Cabin space - crew 2 2 1 1 1 1 1 1 1 1 <td>Cargo ching</td> <td>Propeller/rudder/thruster</td> <td>12</td> <td>2</td> <td>7</td> <td>3</td> <td></td>	Cargo ching	Propeller/rudder/thruster	12	2	7	3		
Slop/residues tank 3 1 2 Stairs/ladders 33 6 8 19 Steiring gear room 4 2 2 Superstructure deck 1 1 1 Vehicle cargo space 2 1 1		Pump room	4		2	1	1	
Steering gear room 4 - 2 2 Superstructure deck 1 - 1 1 Vehicle cargo space 2 1 1 - Wheelhouse 1 - 1 - 1 Workshop / stores 1 - 1 - 1 Ship / craft type Place on board Number of casualties Serious Less serious Marine incident Boat deck 7 3 4 -	(all types)	Slop/residues tank	3		1	2		
Superstructure deck 1 1 1 Vehicle cargo space 2 1 1 1 Wheelhouse 1 1 1 1 Workshop / stores 1 1 1 1 1 Ship / craft type Place on board Number of casualties Casualty severity Marine incident Boiler room 0 1 2 1 1 1 Boiler room 0 1 2 2 1 1 1 Bulbous 5 1 2 2 1 1 1 Cabin space - crew 2 2 2 1 1 1 1 Galley spaces/mess room/ 0 1 1 1 1 1 1 1 Fishing vessels Forecastle/Forecastle deck 0 1 1 1 1 1 1 1 1 1 1 1 1 1 1 1 1		Stairs/ladders	33		6	8	19	
Vehicle cargo space2111Wheelhouse1111Workshop / stores1I11Number of casualtiesCasualty severityVerySeriousMarine incidentShip / craftPlace on boardCasualtiesMarine incidentBoat deck73Marine incidentBoiler room0IIIIBridge deck945IIIIBulbous5122IIIIICompressor room0II <td></td> <td>Steering gear room</td> <td>4</td> <td></td> <td></td> <td>2</td> <td>2</td>		Steering gear room	4			2	2	
Wheelhouse111Workshop / stores111Ship / craft typePlace on boardNumber of casualtiesCasualty severityBoat deck734Boiler room01Bridge deck945Bulbous5122Bunker tank111Cabin space - crew222Compressor room011Compressor room011Forecastle/Forecastle deck011Forecastle/Forecastle deck111Galley spaces/mess room/day532Gangway111Keel111Over side1436Poop deck111Propeller/rudder/thruster1165Pump room222Weelhouse431		Superstructure deck	1				1	
Workshop / stores1Image: class of class o		Vehicle cargo space	2	1	1			
Ship / craft typePlace on boardNumber of casualtiesCasualty severityVery seriousSeriousLess seriousMarine incidentBoat deck734Boiler room011Bridge deck945Bulbous5122Bunker tank111Cabin space - crew222Compressor room011Engine room/control room59244Fishing vesselsGangway11Keel111Other58425Poop deck11Propeller/ruder/thruster11Propeller/ruder/thruster11Pump room22Superstructure deck11Pump room22Superstructure deck11Wheelhouse43Superstructure deck1Superstructure deck1Supers		Wheelhouse	1			1		
Snip / Crart typePlace on boardof casualtiesVery seriousSeriousLess seriousMarine incidentBoat deck7341Boiler room09451Bridge deck94511Bulbous51221Bunker tank1111Cabin space - crew2221Compressor room0111Engine room/control room5924413Forecastle/Forecastle deck0111Galley spaces/mess room/day5322Gangway1111Keel1111Other5842529Over side143651Poop deck11111Propeller/rudder/thruster11651Pump room22211Steering gear room5551Superstructure deck1111Wheelhouse4311		Workshop / stores	1				1	
Boat deck734Boit com0Bridge deck945Bulbous5122Bunker tank1-1Cabin space - crew22-Compressor room0Engine room/control room59244Forecastle/Forecastle deck0Freeboard deck211Galley spaces/mess room/day532Over side11-Over side1436Poop deck11-Propeller/rudder/thruster1165Pump room222Steering gear room55-Superstructure deck11-Wheelhouse431		Place on board	of					
Boiler room 0 Bridge deck 9 4 5 Bulbous 5 1 2 2 Bunker tank 1 1 1 Cabin space - crew 2 2 2 <th>туре</th> <th></th> <th>casualties</th> <th></th> <th>Serious</th> <th></th> <th></th>	туре		casualties		Serious			
Bridge deck 9 4 5 Bulbous 5 1 2 2 Bunker tank 1 1 1 1 Cabin space - crew 2 2 2 1 Compressor room 0 - - - Engine room/ control room 59 2 44 13 Forecastle/Forecastle deck 0 - - - Freeboard deck 2 1 1 - - Galley spaces/mess room/day 5 3 2 - - - Keel 1 1 1 -		Boat deck	7		3	4		
Bulbous 5 1 2 2 Bunker tank 1 1 1 Cabin space - crew 2 2 1 Compressor room 0 1 1 Engine room/ control room 59 2 44 13 Forecastle/Forecastle deck 0 1 1 1 Galley spaces/mess room/day 5 3 2 1 Gangway 1 1 1 1 Keel 1 1 1 1 Other 58 4 25 29 1 Other 58 4 25 29 1 1 Propeller/rudder/thruster 11 1		Boiler room	0					
Bunker tank111Cabin space - crew222Compressor room0Engine room/ control room59244Forecastle/Forecastle deck0Freeboard deck211Galley spaces/mess room/day532Gangway111Keel11Other58425Over side1436Poop deck11Propeller/rudder/thruster116Pump room222Steering gear room555Superstructure deck11Wheelhouse431						5		
Cabin space - crew222Compressor room0Engine room/ control room5924413Forecastle/Forecastle deck0Freeboard deck2111Galley spaces/mess room/day53232Gangway11Keel11Other584Other584Poop deck11Propeller/rudder/thruster11Propeller/rudder/thruster1165Pump room22Steering gear room55Superstructure deck11Wheelhouse4311		Bulbous		1	2	2		
Compressor room0Engine room/ control room5924413Forecastle/Forecastle deck0Freeboard deck211Galley spaces/mess room/day532Gangway111Keel111Other5842529Over side14365Poop deck111Propeller/rudder/thruster1165Pump room222Steering gear room555Superstructure deck111Wheelhouse431						1		
Engine room/ control room5924413Forecastle/Forecastle deck0Freeboard deck211Galley spaces/mess room/day532Gangway111Keel11Other5842529Over side14365Poop deck111Propeller/rudder/thruster1165Pump room222Steering gear room555Superstructure deck111Wheelhouse431		•	-		2			
Forecastle/Forecastle deck0Freeboard deck211Galley spaces/mess room/day532Gangway111Keel11Other58425Over side1436Poop deck11Propeller/rudder/thruster116Pump room22Steering gear room55Superstructure deck11Wheelhouse43Other31		•	-					
Freeboard deck211Galley spaces/mess room/day532Gangway111Keel11Other58425Over side1436Poop deck11Propeller/rudder/thruster116Pump room22Steering gear room55Superstructure deck11Wheelhouse43Other11	**			2	44	13		
Galley spaces/mess room/day532Gangway111Keel11Other58425Over side1436Poop deck11Propeller/rudder/thruster116Pump room22Steering gear room55Superstructure deck11Wheelhouse431								
Fishing vesselsGangway111Keel1111Other5842529Over side14365Poop deck111Propeller/rudder/thruster1165Pump room222Steering gear room551Superstructure deck111Wheelhouse431								
Keel 1 1 1 Other 58 4 25 29 Over side 14 3 6 5 Poop deck 1 1 1 Propeller/rudder/thruster 11 6 5 Pump room 2 2 1 Steering gear room 5 5 1 Superstructure deck 1 1 1 Wheelhouse 4 3 1					3			
Other 58 4 25 29 Over side 14 3 6 5 Poop deck 1 1 1 Propeller/rudder/thruster 11 6 5 Pump room 2 2 1 Steering gear room 5 5 1 Superstructure deck 1 1 1 Wheelhouse 4 3 1						1		
Over side14365Poop deck111Propeller/rudder/thruster1165Pump room222Steering gear room551Superstructure deck111Wheelhouse431	vessels			Δ		20		
Poop deck11Propeller/rudder/thruster1165Pump room222Steering gear room555Superstructure deck111Wheelhouse431								
Propeller/rudder/thruster1165Pump room222Steering gear room555Superstructure deck111Wheelhouse431				3	6			
Pump room222Steering gear room555Superstructure deck111Wheelhouse431					6			
Steering gear room55Superstructure deck11Wheelhouse431			-			5		
Superstructure deck11Wheelhouse431								
Wheelhouse431		Steering gear room						
		Superstructure dock	1					
Tunnel / duct keel 1 1			1			1		



Ship / craft		Number		Casualty	severity	
type	Place on board	of casualties	Very serious	Serious	Less serious	Marine incident
	Accommodation (other spaces)	11		5	6	
	Ashore	1				1
	Auxiliary engine room	2		2		
	Ballast tank	1		1		
	Bathroom, shower, toilet	5		1	4	
	Boat deck	14		3	11	
	Boiler room	4		1	3	
	Bridge deck	5		1	4	
	Bulbous	9		1	8	
	Bunker tank	1		1		
	Cabin space - crew	4		3	1	
	Cabin space - passengers	8	1	3	4	
	Chain locker	7			7	
	Closed deck cargo space	3			3	
	Cofferdam/ void space	2		1	1	
	Corridor	4			4	
	Engine room/ Control Room/department	313	1	58	253	1
_	Forecastle/Forecastle deck	1			1	
Passenger	Forepeak tank	2			2	
Ships	Freeboard deck	5		1	4	
(all types)	Galley spaces/mess room/day room	7	1		6	
	Gangway	67		14	53	
	Keel	3		2	1	
	Open deck cargo space	1		1		
	Other	198	7	46	143	2
	Over side	19	2	4	12	1
	Poop deck	3		2	1	
	Propeller/rudder/thruster	80		19	61	
	Pump room	2		2		
	Restaurant/Bar	6		1	5	
	Ro-Ro vehicle deck ramp	10	1	1	8	
	Stairs/ladders	55		10	45	
	Steering gear room	15		8	7	
	Superstructure deck	4	2		2	
	Tunnel / duct keel	5		3	2	
	Vehicle cargo space	17	1	8	8	
	Wheelhouse	2		1	1	
	Workshop / stores	2		1	1	



Ship / craft	Place on board	Number of		Casualty	severity	
type	Place on board	casualties	Very serious	Serious	Less serious	Marine incident
	Accommodation (other	1			1	
	spaces)					
	Ashore	1	1			
	Boat deck	1			1	
	Cabin space - passengers	4		2	2	
	Engine room/department	7	2	3	2	
	Freeboard deck	1			1	
Recreational	Gangway	3			3	
crafts	Other	22		7	15	
	Over side	4	1	1	2	
	Propeller/rudder/thruster	2	1	1		
	Stairs/ladders	1			1	
	Tunnel / duct keel	1		1		
	Accommodation - Cabin space	1			1	
	Boat deck	8		4	4	
	Bridge deck	2		2		
	Cabin space - crew	0				
	Engine room/space	13		4	9	
	Freeboard deck	1	1			
	Open deck cargo space	0				
Service	Ballast tanks	1			1	
vessels	Other	19		5	14	
	Over side	1	1			
	Propeller/rudder/thruster	6		4	2	
	Steering gear room	1			1	
	Superstructure deck	1		1		
	TOTAL	2006	70	548	1075	318



MARINE ACCIDENTS (except very serious) worldwide¹ (Source: EMCIP, 31-12-2017)



¹ Google Maps are used for depicturing. The mapped occurrences are concerning the time period 2011 until 31/12/2017 and are under the scope of HBMCI (concerning ships with Greek flag, with Greek seamen on board, passing through Greek territorial waters, or establishing Greece as an interested State in any other way).





VERY SERIOUS MARINE ACCIDENTS Worldwide² (Source: EMCIP, 31-12-2017)

² Google Maps are used for depicturing. The mapped occurrences are concerning the time period 2011 until 31/12/2017 and are under the scope of HBMCI (concerning ships with Greek flag, with Greek seamen on board, passing through Greek territorial waters, or establishing Greece as an interested State in any other way).

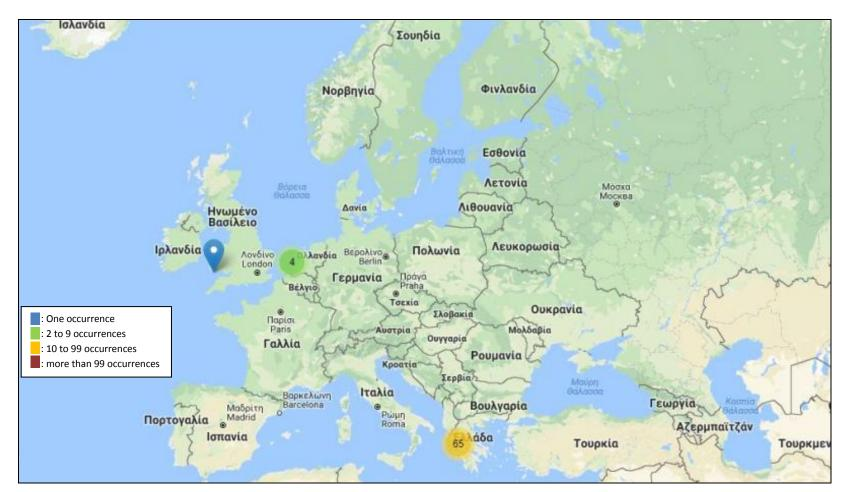


MARINE ACCIDENTS (except very serious) in European territory³ (Source: EMCIP, 31-12-2017)



14

³ Google Maps are used for depicturing. The mapped occurrences are concerning the time period 2011 until 31/12/2017 and are under the scope of HBMCI (concerning ships with Greek flag, with Greek seamen on board, passing through Greek territorial waters, or establishing Greece as an interested State in any other way).



VERY SERIOUS MARINE ACCIDENTS in European territory⁴ (Source: EMCIP, 31-12-2017)



⁴ Google Maps are used for depicturing. The mapped occurrences are concerning the time period 2011 until 31/12/2017 and are under the scope of HBMCI (concerning ships with Greek flag, with Greek seamen on board, passing through Greek territorial waters, or establishing Greece as an interested State in any other way).

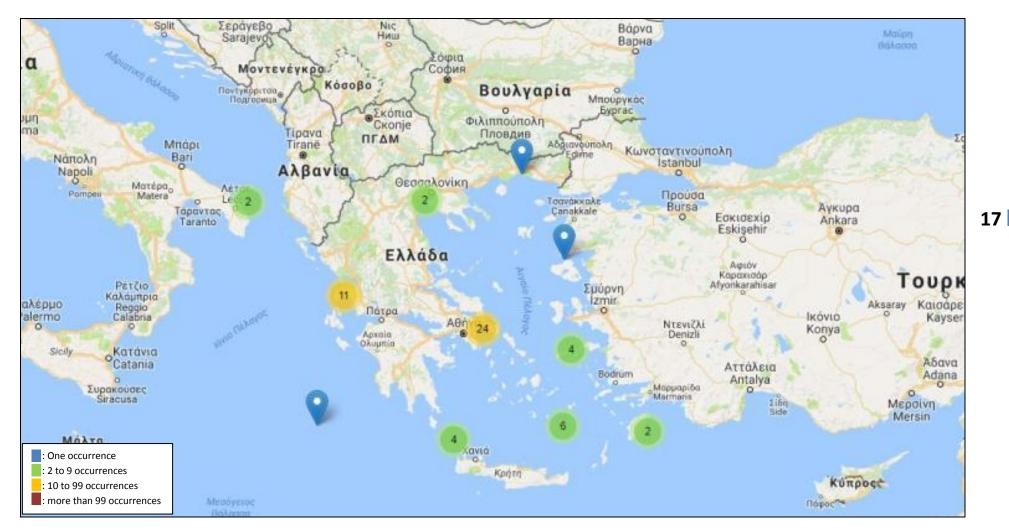




MARINE ACCIDENTS (except very serious) in Greek territory⁵ (Source: EMCIP, 31-12-2017)

⁵ Google Maps are used for depicturing. The mapped occurrences are concerning the time period 2011 until 31/12/2017 and are under the scope of HBMCI (concerning ships with Greek flag, with Greek seamen on board, passing through Greek territorial waters, or establishing Greece as an interested State in any other way).





VERY SERIOUS MARINE ACCIDENTS in Greek territory⁶ (Source: EMCIP, 31-12-2017)

⁶ Google Maps are used for depicturing. The mapped occurrences are concerning the time period 2011 until 31/12/2017 and are under the scope of HBMCI (concerning ships with Greek flag, with Greek seamen on board, passing through Greek territorial waters, or establishing Greece as an interested State in any other way).



INVESTIGATIONS' PROGRESS

At the following tables, the investigations' progress is displayed, for marine accidents which occurred from 19/11/2012 up to end of 2017.

INVESTIGATIONS' PROGRESS (2013) Last update: 31-12-2017 INVESTIGATION PROCESS (Stages marked have been completed)												
	Last update: 31-12-2017 INVESTIGATION PROCESS (Stages marked have been completed) INVESTI-											
No	OCCURRENCE	DATE OF OCCURRENCE	INVESTI- GATION COMMEN- CEMENT/ INVESTIGA- TORS AD HOC	COLLECTING DATA	ANALYSIS	REPORT PRODUCING (DRAFT)	CONSULTATI- ON OF DRAFT REPORT/ PUBLISH- MENT OF FINAL REPORT	INTERIM REPORT*				
1	FIRE ON BOARD Ro-Pax KRITI II	19/11/2012	voyage from passengers a which coul "drencher" berthed by	At the fore part of the main garage of Ro-Pax "KRITI II", while on voyage from Venice to Patras, carrying 87 crew and 113 passengers and almost 4 nm before Patras port, , there was a fire which could not be extinguished with by the use of her "drencher" system or by the emergency teams. The vessel berthed by own means and the passengers evacuated through the side ramp. The fire was extinguished by the fire brigade at the port.								
2	FOUNDERING OF TUG BOAT ARTEMIS V FROM M/V JSM	20/02/2013	Kiato port. while the to resulted to	During her r wline had no the Tugbo	naneuvering, t been releas oat's progre	JSM used he ed by ARTEM ssive heelin	of M/V JSM at er propulsion IIS V and that g over and abandon and		18			
3	DEATH OF SEAMAN AFTER FALLING OVERBOARD PASSENGER-LAUNCH VAGGELIO	25/02/2013	"EVIAPETRO for his dis His body v	At the anchorage of Elefsis port, shortly after the Cook of M/T "EVIAPETROL I" had boarded the Passenger-Launch "VAGGELIO" for his disembarkation, he lost his balance and fell overboard. His body was recovered after approximately 20 mins and transported to the nearest Hospital where he was pronounced dead.								
4	FOUNDERING OF BARGE AGIOS DIONYSIOS	02/03/2013	at Alikes Kite the ingress stern for the persons on transported	rous, Katerini, of water insid he exhaust g board were	she listed rap de her engine gases and th recovered l shore. The ba	bidly and foun e room by op e rudder me by a nearby	aculture area dered, due to enings at her echanism. All v vessel and ecovered and					
5	DEATH OF SEAMAN ON BOARD PASSENGER SHIP NORWEGIAN JADE	08/03/2013	JADE" at Kat back hitting and throwin	takolo port, a an A/B Sean ng him overbo ecovered from	forward sprir nan who was oard. His injur	ng line parted s on the moo ries had been	'NORWEGIAN and snapped ring platform fatal and his later by Coast					



No	OCCURRENCE	DATE OF OCCURRENCE	INVESTI- GATION COMMENCE MENT/ INVESTIGA- TORS AD HOC	COLLECTIN G DATA	ANALYSIS	REPORT PRODUCING (DRAFT)	CONSULTATI- ON OF DRAFT REPORT/ PUBLISH- MENT OF FINAL REPORT	INTERIM REPORT*		
6	Collision of M/V Pirireis and M/V Consouth	29/04/2013	collided in o	On 29 April 2013 at 04:43 M/V "CONSOUTH" and M/V "PIRIREIS" ollided in open sea approximately 82 nm WSW of Sapientza Islet. <i>A</i> /V "PIRIREIS" was foundered and ten of her crew members vere lost.						
7	INJURY OF SEAMAN ON BOARD Ro-Pax NISOS KEFALLONIA	17/05/2013	during his at	tempt to mo injured at h	FALLONIA" was ove a rope tied is left thumb a l care.	to a rubber fe	ender, a			
8	IMPACT OF M/T MANDOUDI ON THE PIER	01/06/2013	"SEABOURN of "MANTOL collided with	During the approach of M/T "MANTOUDI" towards the Cruise ship "SEABOURN SPIRIT", due to a malfunction of the engine controls of "MANTOUDI", she contacted the Cruise vessel and then collided with the pier, sustaining cracks and bucklings at her fore part. No injury was reported.						
9	FIRE ON BOARD Ro-Pax NISOS MYKONOS	14/06/2013	the funnel of permanent (was extingui onboarded	During her passage towards Karlovasi port, Samos, a fire inside the funnel of Ro-Pax "NISOS MYKONOS" started. The vessel's permanent CO2 fire extinguishing system was used and the fire was extinguished almost one hour after it started. The passengers onboarded another passenger vessel for safety reasons and "NISOS MYKONOS" was towed to the port.						
10	COLLISION OF M/V BARU SATU AND M/V KATHERINE	04/07/2013	SATU" and collided, app Andros Islan were report vessels rema until 07 Ju sailed under	d M/V proximately and. Weather ted to be ained collide ly when " r towage to	8 M/V "BARU "KATHERINE" 8,2 nm SW of er conditions good. Both ed and afloat BARU SATU" o Elefsis Gulf wed to Lavrio					
11	DEATH OF TRUCK DRIVER ON BOARD Ro-Pax SORRENTO	10/07/2013	On 09 July 2 from Brindis dead at the leads to the accidentally	i port to Igo permanent upper car o released and	Ro-Pax "SORF pumenitsa port external car ra deck. The brak d the truck ran vehicles, causir	t, a truck driv mp on the po e of a truck o over and viol	er was found rt side, which cab had been ently trapped			



No	OCCURRENCE	DATE OF OCCURRENCE	INVESTI- GATION COMMENCE MENT/ INVESTIGA- TORS AD HOC	COLLECTING DATA	ANALYSIS	REPORT PRODUCING (DRAFT)	CONSULTATI- ON OF DRAFT REPORT/ PUBLISH- MENT OF FINAL REPORT	INTERIM REPORT*	
12	DEATH OF 3 rd ENGINEER ON BOARD M/V CAPTAIN PETROS H	23/08/2013	anchorage a vessel's Wa with hot oi	On 23 August 2013, while M/V "CAPTAIN PETROS H" was at anchorage at Ponta Da Madeira, Brazil, during the cleaning of vessel's Waste Oil Settling Tank, the 3 rd Engineer was covered with hot oily residuals and sustained burns which caused his death at Sao Luis (Brazil) hospital on 04 September 2013.					
13	DEATH OF VISITOR ON BOARD Ro-Pax NISOS RODOS	24/09/2013	"NISOS ROI garage, the on top of it	ember 2013, DOS" with fre co-driver of th ts tank, fell o ch caused his o	esh water by ne truck slipp n the deck a	 a tank truc ed on his atte nd sustained 	k inside her mpt to climb severe head		
14	FOUNDERING OF M/V STELLA	02/11/2013	On 02 November 2013, M/V "STELLA" impacted on the rocky coast of the islet of Astakida (18 nm W of Carpathos island) and foundered near that position, approximately 30 minutes after the impact. 5 seamen managed to abandon the vessel using a liferaft and were recovered by a HCG helicopter and transferred to Rhodes island. The vessel's Master died and his body was found at a coast of Thira island on 11 November 2013.						20
15	IMPACT OF PASSENGER SHIP MSC MAGNIFICA ON THE DOCK	20/11/2013	tug, due to and on the over the v deformation	While MSC MAGNIFICA was entering Piraeus port escorted by a tug, due to wind gusts her port bow impacted on the breakwater and on the concrete round red light hut. A crack on her port side over the waterline was created as well as scratches and deformations under the waterline. No injury, water ingress or pollution were reported.					
16	FOUNDERING OF M/V NOUR M	11/12/2013	heavy weat contacted o	R M" was mo her the fore continuously No pollution v	mooring lin with the pie	es parted an r, which res	d the vessel		
17	GROUNDING OF M/T ALIAKMON	13/12/2013			ALIAKMON Ermoupolis coast. Non was injure pollution v vessel was	grounded 1 port, Syros, e of the 23 cr ed. No wate was reported as detached of 2 tugs an	ew members r ingress or , either. The with the		



No	OCCURRENCE	DATE OF OCCURRENCE	INVESTI- GATION COMMEN- CEMENT/ INVESTIGA- TORS AD HOC	COLLECTING DATA	ANALYSIS	REPORT PRODUCING (DRAFT)	CONSULTATI- ON OF DRAFT REPORT/ PUBLISH- MENT OF FINAL REPORT	INTERIM REPORT*
18	GROUNDING OF PASSENGER- HYDROFOIL FLYING DOLPHIN XVII ON AN ISLET	18/12/2013			Hydrofoil while on vo Poros islar onboard, gr Tselevinia is transported passenger la reported. T and sailed	"FLYING DOI yage from Hy nd with 29 ounded at th slets. All pass at Galata aunches and i he vessel w	B, Passenger LPHIN XVII", vdra island to passengers e sea area of sengers were is port by no injury was vas detached ans to Poros atrol craft.	
19	DEATH OF SEAMAN ON BOARD C/V EVER URBAN	26/12/2013			"EVER URB/ nm W of K reported th hospitalized lower lim transported to Katakolo	AN" was appr (atakolo port at a Seaman due to a fr b. The Se unconscious port and fro pital where	by a Tugboat m there to a	



	I	NVESTIGA	TIONS' P	ROGRESS	6 (2014)				
No	OCCURRENCE	DATE OF OCCURRENCE	INVESTI- GATION COMMEN- CEMENT/ INVESTIGA- TORS AD HOC	COLLECTING DATA	ANALYSIS	REPORT PRODUCING (DRAFT)	CONSULTATI- ON OF DRAFT REPORT/ PUBLISH- MENT OF FINAL REPORT	INTERIM REPORT*	
1	GROUNDING OF C/V YUSUF CEPNIOGLOU ON MYCONOS	08/03/2014	Turkey for I island. A n overboard a completely	C/V "YUSUF CEPNIOGLOU" which had departed from Smyrni, Furkey for Bizerte, Tunisia, grounded on the N coast of Mykonos sland. A number of the 204 containers she was carrying fell overboard and the vessel suffered a total loss. All hull parts were completely removed by the area by a salvage group on 23 September 2014.					
2	DEATH OF TECHNICIAN AFTER FALLING OVERBOARD LAUNCH BOAT "DRACON TAXIARCHIS"	11/04/2014	disembark embark the overboard a	M/T "ROYAL e passenger l and lost consci overed and t	OAK", at Pir aunch "DRAH iousness.	aeus port ar ON TAXIARC	s attempt to nchorage and CHIS", he fell where he was	X	22
3	FOUNDERING OF M/V AGIA MARINA	24/04/2014	area 30 nm due to wate members recovered a	On 24 April 2014, M/V "AGIA MARINA" while sailing at the sea area 30 nm W of Crete island carrying 06 trucks, was foundered due to water ingress at her ballast tanks, as stated by the crew members who were recovered. 04 crew members were recovered and 03 crew members (the Master, the Electrician and the Motorman) were reported missing.					
4	EXPLOSION ON BOARD M/V NAKHODKA	26/04/2014	at Amaliapo followed by Engineer ar Brigade squ	v fire, which o nd 3 rd Enginee	nen there was caused the se er. The fire w Engineer died	s an explosio rious injury o vas extinguish on 23 May	port facilities n at the bow of vessel's 1 st ned by a Fire 2014, at the		
5	GROUNDING OF Ro-Pax PREVELIS ON ISLET	03/05/2014			carrying 190 members gr at Santorini neither wat) passengers ounded on A . No injury v er inflow. Th own means a	x "PREVELIS" and 75 crew spronisi islet, vas reported, ie vessel was and arrived at		



No	OCCURRENCE	DATE OF OCCURRENCE	INVESTI- GATION COMMEN- CEMENT/ INVESTIGA- TORS AD HOC	COLLECTING DATA	ANALYSIS	REPORT PRODUCING (DRAFT)	CONSULTATI- ON OF DRAFT REPORT/ PUBLISH- MENT OF FINAL REPORT	INTERIM REPORT*	
6	EXPLOSION ON BOARD FLOATING SEPARATOR TASOS II	17/06/2014			during clea pump room the Seamar	ning works in an explosion who was pe s injured. The	ssaloniki port, nside vessel's occurred and erforming the ere was no fire		
7	DEATH OF SEAMAN ON BOARD TUG BOAT MEGAS ALEXANDROS	25/08/2014			ALEXANDRO Piraeus ar member fel recovered	DS" was at the theorage are loverboard. by a HCG of to the hosp	e T/B "MEGAS the Southern ea, a crew After he was craft he was ital where he		
8	GROUNDING OF M/V INCE INEBOLU ON ASTYPALAIA	05/09/2014	On 05 September 2014 B/C "INCE INEBOLU", in ballast condition grounded on a rocky coast at the sea area SE of Astypalaia island The vessel suffered extensive damage (cracks and deformations of the hull plating at her fore part at a length of 21 meters. No injuries or pollution were reported.				ypalaia island. deformations)		23
9	GROUNDING OF Ro-Pax EUROPALINK ON ISLET	21/09/2014	passengers Peristerai	and 70 crev N of Corf ents. She reacl	w members ^T u, sustainin	grounded on g breaches	carrying 693 the islet of to several ans. No injury		
10	FIRE ONBOARD Ro-Pax IERAPETRA L	29/11/2014		lgoumenitsa passengers funnel, appr fire was ex reached the	, Greece with onboard, a fi oximately at tinguished by	23 crew men ire broke out 27 n.m. SE of 7 the crew a lisi using one	lisi, Italy for mbers and no t at her port f Brindisi. The and the ship Main Engine.		
11	DEATH OF BOSUN ONBOARD M/V PANORIA	01/12/2014	cranes, he and was fa	process of the er Bosun fell fr tally injured. <i>I</i> r, its other end	om the crane Although a saf	boom onto a ety line had b	een attached		



No	OCCURRENCE	DATE OF OCCURRENCE	INVESTI- GATION COMMEN- CEMENT/ INVESTIGA- TORS AD HOC	COLLECTING DATA	ANALYSIS	REPORT PRODUCING (DRAFT)	CONSULTATI- ON OF DRAFT REPORT/ PUBLISH- MENT OF FINAL REPORT	INTERIM REPORT*	
12	GROUNDING AND FOUNDERING OF FISHING VESSEL AGIA MARINA AT LESVOS ISLAND	21/12/2014	Molyvos, Le a malfunctio the vessel r "Kseres". Al	While the fishing vessel was returning to her port destination at Molyvos, Lesvos, Greece and the prevailing wind was NW 6-7 Bft, a malfunction of the power unit of the steering system rendered the vessel rudderless. She grounded at the rocky coast of Cape "Kseres". All 5 persons on board abandoned the vessel and swam to the coast. A few hours later the vessel was foundered.					
13	DEATH OF PASSENGERS FOLLOWING A FIRE ONBOARD Ro-Pax NORMAN ATLANTIC**	28/12/2014	**Lead Inve After 4 hour ship was un detected. A later a black 452 persons deaths have missing.						



	l	NVESTIGA	TIONS' P	ROGRESS	(2015)							
No	OCCURRENCE	DATE OF OCCURRENCE	INVESTI- GATION COMMEN- CEMENT/ INVESTIGA- TORS AD HOC	COLLECTING DATA	ANALYSIS	REPORT PRODUCING (DRAFT)	CONSULTATI- ON OF DRAFT REPORT/ PUBLISH- MENT OF FINAL REPORT	INTERIM REPORT*				
1	DEATH OF BOSUN OF M/V LAMBAY**	10/01/2015	The vessel I port of Aliv hatches the to collect ca	**Lead Investigating State: Liberia The vessel loaded with Pet Coke would discharge her cargo at the port of Aliveri, Greece. Prior to the opening of the cargo holds' natches the ship's Bosun entered the manhole of Cargo Hold No.7 o collect cargo sample and by the time he was lifted to the main deck he had already died.								
2	GROUNDING AND TOTAL LOSS OF M/V GOODFAITH AT ANDROS ISLAND***	11/02/2015	The ship wh island and h No injury wa	tially Intereste nich was unloa ner 22 crew me as reported. T 5 months late	ded grounded embers were he shipwreck	l at the coast rescued by a l	nelicopter.	Ň				
3	GROUNDING AND FOUNDERING OF M/V KEREM S AT LEVITHA ISLET	19/02/2015	her impact while the assistance, crew memb	The ship which was unloaded suffered a loss of her rudder after her impact at a rocky coast of Patmos island. A few hours later while the ship was expecting a Tugboat from Piraeus for assistance, she drifted and grounded at Levitha islet. All her 6 crew members were rescued by helicopter. At 23/02/2015 the ship was foundered.								
4	DEATH OF BOSUN OF M/V KOSMAS V	26/02/2015	AB Seaman opening, to members o assist him. them, the v	entered the	manhole of C sample but lo ther fell unco ere all lifted n, had already	Cargo Hold No st his senses. Discious afte to the main or died. The re	deck, one of					
5	DEATH OF ONE FISHERMAN AND FOUNDERING OF FISHING BOAT MAKRIS MANOLIS	14/03/2015	distance of locals had s	spotted parts nly fisherman	he port of Bal of its fishing	i, Rethymno, equipment flo	Greece, after Dating at that					



No	OCCURRENCE	DATE OF OCCURRENCE	INVESTI- GATION COMMEN- CEMENT/ INVESTIGA- TORS AD HOC	COLLECTING DATA	ANALYSIS	REPORT PRODUCING (DRAFT)	CONSULTATI- ON OF DRAFT REPORT/ PUBLISH- MENT OF FINAL REPORT	INTERIM REPORT*	
6	DEATH OF CHIEF ELECTRICIAN OF HSC HIGHSPEED V FOLLOWING A FIRE ONBOARD	23/03/2015	the passens immediatel spaces. All	gers' "Busines y spread to workers and her Chief Elect	ss Seating" or the other ac d crew mana	the Upper D ccommodation ged to aban	e broke out at Deck, and was n and bridge don the ship r found at the	Ø	
7	DEATH OF 3 FISHERMEN AFTER FOUNDERING OF FISHING VESSEL PANAGIOTIS F	24/03/2015			coast of Er were 5 per foundered recovered b 3 were fo bodies of 2	mioni, Greece rsons onboard and 2 pe by a passing cr und dead la	inded at the e while there d. The vessel ersons were raft. The other ater on. The e found inside ion spaces.		
8	DEATH OF FISHERMAN ONBOARD FISHING VESSEL LIVERIS FOTINI II	13/04/2015	and mainte onboard, a	While the fishing boat was moored at Keramoti, Kavala, Greece and maintenance works were being carried out by the fishermen onboard, a welded fixed point of her crane detached and the crane's boom fell onto one fisherman who was deadly injured.					
9	FIRE AND FOUNDERING OF PASSENGER VESSEL MELTEMI II NEAR KEFALONIA ISLAND	10/05/2015	Greece, on the accomn	While the passenger vessel was sailing 1.4 n.m. SE of Kefalonia, Greece, only with her Commander onboard, a fire broke out at the accommodation spaces. The Commander onboarded a nearby sailing vessel and MELTEMI II foundered later on.					
10	GROUNDING OF PASSENGER SHIP ALEXANDROS NEAR AEGINA ISLAND	28/06/2015	cape Trould vessel via vessel after	The passenger vessel with 18 persons onboard grounded near cape Troulos of Aegina island. Her passengers abandoned the vessel via ships sailing near and no injury was reported. The vessel after being towed by a Tugboat, sailed by own means for the nearest port.					
11	DEATH OF MOTORMAN OF TUGBOAT CHRISTOS XXII AT PIRAEUS	07/07/2015	Container during the l it got foule result, it w	towing prov Vessel at D bringing in of d in the Tugb as violently t bers against th injured.	rapetsona, C the towline fr poat's propelle ensed and co	Greece and rom the sea, er axis. As a ponstrained 2			



No	OCCURRENCE	DATE OF OCCURRENCE	INVESTI- GATION COMMEN- CEMENT/ INVESTIGA- TORS AD HOC	COLLECTING DATA	ANALYSIS	REPORT PRODUCING (DRAFT)	CONSULTATI- ON OF DRAFT REPORT/ PUBLISH- MENT OF FINAL REPORT	INTERIM REPORT*	
12	IMPACT OF RO-RO PASS PREVELIS AT THE DOCK OF ANAFI ISLAND PORT	16/07/2015		While the Ro-Ro Passenger was approaching the port of Anafi, Greece, with 217 passengers onboard and with a prevailing NW wind of 6-7 Bft she had an impact with the dock. She suffered a crack on her port aft and a minor water ingress was detected. The vessel reached the following destination port, at Thira island and all passengers disembarked. No injury was reported.					
13	GROUNDING OF HSC FLYINGCAT 4 NEAR THE PORT OF TINOS ISLAND	26/07/2015	due to the t almost 0.2 water ingre and 14 cre fishing and	While approaching the port of Tinos, Greece, and due to the thick fog, the Highspeed Craft grounded almost 0.2 n.m. West of the port entrance. No water ingress was detected. All 239 passengers and 14 crew members abandoned the craft via fishing and pleasure boats which approached. No injury was reported.					
14	AEGEAN PARADISE COLLISION OF CRUISE SHIP AEGEAN PARADISE WITH HCG SAR BOAT 519 NEAR CHIOS PORT	26/07/2015	During the departure of the Cruise Ship from the port of Chios, Greece she collided with a HCG SAR Craft which was at a mission in the area, due to the prevailing thick fog. The SAR Craft was extensively damaged. No injury or pollution was reported.						27
15	DEATH OF ONE SEAMAN INSIDE CARGO HOLD OF M/V IONIC	10/08/2015	In the early morning of 10 th August 2015, while the ship was preparing for unloading at the port of Fangcheng, China, 2 Port Workers and one Seaman entered the Cargo Hold no.1 without it having been properly ventilated. By the time the Officer on Duty went to the spot for their rescue, the Seaman and one of the Port Workers had already						
16	WATER INGRESS AND SINKING OF AQUACULTURE SUPPLY CRAFT MINSTREL AT EVIA	25/08/2015	died. While the Aquaculture Supply Craft was at the aquaculture area of Limni Evias, Greece, water ingress was detected astern, causing her rapid listing and foundering at a depth of 150 m. The 2 persons onboard were recovered by a nearby craft and transported safely to the shore.					N	
17	1 SEAMAN DIED AND 7 SEAMEN WERE REPORTED MISSING AFTER FOUNDERING OF F/V DIMITRIOS AT WEST AFRICA	30/08/2015	Africa with Fishing Vess the bad wes crew manag and were Commande	While fishing at the sea area of West Africa with 19 persons on board, the Fishing Vessel was foundered due to the bad weather. 11 members of her crew managed to abandon the vessel and were rescued. Her Greek Commander was found dead a few days later whereas 7 African Seamen					



No	OCCURRENCE	DATE OF OCCURRENCE	INVESTI- GATION COMMEN- CEMENT/ INVESTIGA- TORS AD HOC	COLLECTING DATA	ANALYSIS	REPORT PRODUCING (DRAFT)	CONSULTATI- ON OF DRAFT REPORT/ PUBLISH- MENT OF FINAL REPORT	INTERIM REPORT*
18	FIRE AT THE MAIN ENGINE ROOM OF Ro-Pax KRITI II AT PERAMA	18/10/2015			berthing at broke out Room space the Main E system and use of th	Perama, G inside her e. The fire wangines' fuel o was extinguis e permaner	ight's ship's reece a fire Main Engine as located at oil treatment shed with the at CO2 fire o injury was	
19	FOUNDERING OF TUG BOAT RAFINA AT THE PORT OF TINOS ISLAND	24/12/2015	T/B RAFINA was inside the port of Tinos island, Greece and during her mooring operation a water ingress occurred inside her engine compartment. The flooding could not be controlled and resulted to the Tugboat's foundering.					



INVESTIGATIONS' PROGRESS (2016)										
No	OCCURRENCE	DATE OF OCCURRENCE	INVESTI- GATION COMMEN- CEMENT/ INVESTIGA- TORS AD HOC	COLLECTING DATA	ANALYSIS	REPORT PRODUCING (DRAFT)	CONSULTATI- ON OF DRAFT REPORT/ PUBLISH- MENT OF FINAL REPORT	INTERIM REPORT*		
1	DEATH OF SEAMAN OF C/V "MAERSK KURE", GREEK FLAG AT BREMERHAVEN, GERMANY**	06/02/2016	During the container t parted and of the bow	**Lead Investigating Member-State: Germany During the mooring operation of C/V MAERSK KURE at the container terminal in Bremerhaven, Germany a mooring line parted and struck one Filippino seaman, age 56 who was member of the bow mooring team. The casualty passed away en route to the local hospital.						
2	DEATH OF SEAMAN OF B/C "DORIC SPIRIT", FLAG GREECE IN PORT OF MONROVIA, LIBERIA	16/02/2016		During the discharging operation of the Bulk Carrier "DORIC SPIRIT", Flag Greece, at the port of Monrovia, Liberia, one Filippino seaman, age 49, fell from the ladder of Cargo Hold no.3. He was seriously injured and transferred to a local hospital, where he passed away a few hours later.						
3	COLLISION OF M/V "ARKLOW WILLOW, IRISH FLAG WITH F/V "AGIOS NEKTARIOS", GREEK FLAG N OF KILLINI, GREECE	02/04/2016	During fishing operation of F/V "AGIOS NEKTARIOS", Flag Greece, a collision with M/V "ARKLOW WILLOW", Flag Ireland, occurred, resulting to material damages of the F/V. Both vessels berthed at Killini port. No pollution or injury were reported.						29	
4	COLLISION OF M/V "ANANGEL COURAGE", GREEK FLAG WITH F/V "MIN JIN YU", CHINA FLAG - 08 FISHERMEN MISSING	10/08/2016	While M/V "ANANGEL COURAGE", Greek Flag was en route from Nantong, China, to Australia, in ballast condition, at 20:05 UTC on 10 th August 2016, approximately 85 nm NNE off Taiwan coast, collided with F/V "MIN JIN YU 05891", China Flag. A SAR operation was conducted by the Japanese MRCC and 06 out of 14 fishermen were rescued. The remaining 08 crew members of the F/V are missing.				X			
5	COLLISION OF P/Y "DUENTE" WITH PASSENGER BOAT "ANTONIA" AT AEGINA, GREECE - FOUNDERING OF "ANTONIA" AND DEATH OF 04 PERSONS	16/08/2016	High Speed Pleasure Craft "DUENDE", Flag Greece, with 04 persons on board, collided with Passenger Boat "ANTONIA", Flag Greece, carrying 24 persons, at the sea area SW off Aegina island, Greece. 04 of the 24 persons on board "ANTONIA" were killed, including her skipper, whereas 05 passengers were injured.							



No	OCCURRENCE	DATE OF OCCURRENCE	INVESTI- GATION COMMEN- CEMENT/ INVESTIGA- TORS AD HOC	COLLECTING DATA	ANALYSIS	REPORT PRODUCING (DRAFT)	CONSULTATI- ON OF DRAFT REPORT/ PUBLISH- MENT OF FINAL REPORT	INTERIM REPORT*	
6	GROUNDING OF RO-RO "SAFFET BEY", TURKISH FLAG IN NEAPOLI VOION, GREECE	03/09/2016			Ro-Ro Cargo "SAFFET BEY", Turkish Flag, carrying 114 vehicles and 05 containers, 22 crew and 04 drivers, had departed from Trieste, Italy, for Turkey. She grounded at the area of Neapoli Voion, Greece. There was water ingress and after the pumping of the sea water the ship was refloated and towed safely to the Vatika Bay.				
7	DEATH OF TRUCK DRIVER ON BOARD RO-RO "EUROCARGO TRIESTE", MALTA FLAG IN PATRA	06/10/2016			"EUROCARGO the port of Local Time, pressed again steel constru- which move standing by it	D TRIESTE", F Patras, Gree one truck nst the vehicl action by his d while the ts side. He wa est local hosp	ion of Ro-Pax ilag Malta, at ice, at 12:47 driver was e garage side s own truck, casualty was as transferred bital however	X	
8	DEATH OF GREEK BOSUN OF B/C "PACIFIC CEBU", PANAMA FLAG** IN PORT OF SALALAH, OMAN	24/10/2016	During the pof the vess	**Lead Investigating State: Panama During the process of the wire replacement of one of the vessel's cranes (no.3), her Bosun fell from the crane jib and was fatally injured.					30
9	COLLISION OF M/T "AUSTRALIS", GREEK FLAG WITH F/V "ZHE LING YU", CHINA FLAG IN CHINA - 06 FISHERMEN MISSING	28/10/2016	While M/T "AUSTRALIS", Greek Fla was en route from Ningbo, China Singapore, in ballast condition, at noo hours on 28 th October 2016, in positio Lat: 28° 01,7' N, Long: 123° 07,8' E off Ningbo, China), collided with F, "ZHE LING YU", China Flag. A SA operation was conducted by th Chinese MRCC and 06 crew member of the F/V are missing.						
10	FOUNDERING OF M/V CABRERA, ANTIGUA & BARBUDA FLAG, AT ANDROS ISLAND	24/12/2016			Larymna, Gre of Nickel Or coast of And	eece loaded v e, grounded Iros island ar ers were re	parted from vith 3,500 mt at the North nd all her 09 escued by a eported.		



	I	NVESTIGA	TIONS' P	ROGRESS	6 (2017)					
No	OCCURRENCE	DATE OF OCCURRENCE	INVESTI- GATION COMMEN- CEMENT/ INVESTIGA- TORS AD HOC	COLLECTING DATA	ANALYSIS	REPORT PRODUCING (DRAFT)	CONSULTATI- ON OF DRAFT REPORT/ PUBLISH- MENT OF FINAL REPORT	INTERIM REPORT*		
1	GROUNDING OF M/V "ST. GREGORY", BAHAMAS FLAG AT LAKONIA, GREECE	07/06/2017	loaded with bulk and departed Ukraine, f grounded Lakonia, discharging the ship wa	Ukraine, for Sfax, Tunisia. She grounded at the area of Kokkala, Lakonia, Greece. After the discharging and shifting of the cargo the ship was refloated and escorted to Chalkis shipyard for permanent						
2	GROUNDING OF F/V "SYMEON", GREEK FLAG AND DEATH OF HER CAPTAIN, AT ASTYPALAIA, GREECE	15/06/2017			carrying only grounded at island, Greec for her norm Captain was arm was fou	y her Captair a rocky coast e, a few hour nal fishing op not onboard nd entangled s body was fo	Flag Greece, n, was found of Astypalaia is after sailing peration. Her and only his at the ship's und later at a		31	
3	FIRE ON BOARD RO-RO CARGO "MED STAR", CYPRUS FLAG, AFTER HER DEPARTURE FROM RHODES, GREECE**	15/06/2017		**Substantially Interested Member-State: Cyprus On the RO-RO ship with 30 crew, which was carrying 33 Trucks and 02 truck drivers, a fire broke out inside her Engine Room shortly after her departure from the port of Rhodes island, Greece. Most of the crew abandoned the vessel with a lifeboat and the 12 crew members who remained on board managed to extinguish the fire a few hours later.						
4	COLLISION OF WATER TANKER "AEGINA" WITH F/B "PANAGIOTIS" RESULTING IN THE FOUNDERING OF THE F/B AND THE DEATH OF 2 FISHERMEN.	05/07/2017		The small F/B "PANAGIOTIS", carrying 2 fishermen collided with the Water Tanker "AEGINA", resulting in the foundering of the fishing boat and the death of the 02 fishermen.						
5	DEATH OF ONE GREEK ULTRASONIC TECHNICIAN ON BOARD M/V "AGIOS NIKOLAOS I", CYPRUS FLAG, EN ROUTE FROM SINGAPORE TO SHANGHAI***	22/07/2017		***Lead Investigating Member State: Cyprus During the process of the Ultrasonic Thickness Measurements on board M/V "AGIOS NIKOLAOS I", Flag Cyprus, by a Greek Technician, he fell from the ladder in a cargo hold and was fatally injured.						

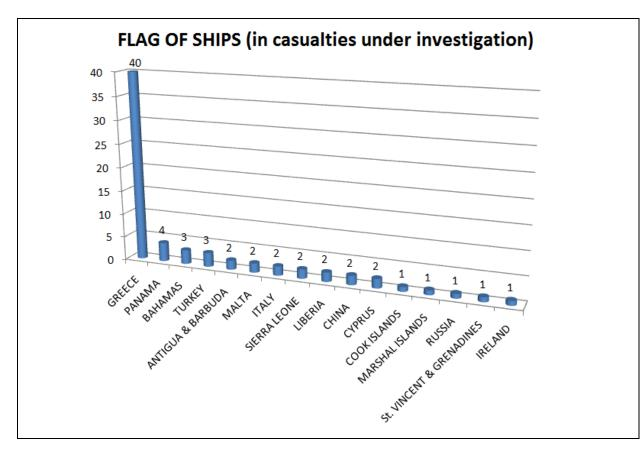


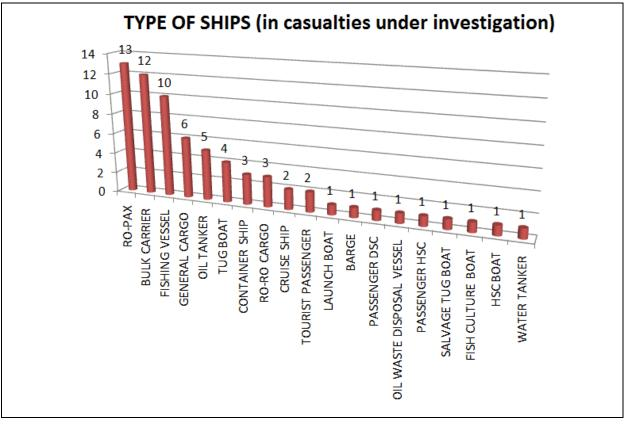
No	OCCURRENCE	DATE OF OCCURRENCE	INVESTI- GATION COMMEN- CEMENT/ INVESTIGA- TORS AD HOC	COLLECTING DATA	ANALYSIS	REPORT PRODUCING (DRAFT)	CONSULTATI- ON OF DRAFT REPORT/ PUBLISH- MENT OF FINAL REPORT	INTERIM REPORT*
6	FOUNDERING OF M/T "AGIA ZONI II" GREEK FLAG AT SARONIKOS GULF, GREECE AND POLLUTION OF THE SEA AREA	10/09/2017	M/T "AGIA ZONI II", Greek Flag, while at anchorage at the sea area near Atalantis island, Piraeus, Greece, loaded with Heavy Fuel Oil and with 02 crew members onboard foundered during night hours, resulting in the pollution of the sea area from her cargo. Her 02 crew members were rescued by a T/B which arrived at scene and found them swimming nearby the foundering vessel.					
7	DEATH OF ONE TRUCK DRIVER IN THE GARAGE OF RO-PAX "BLUE STAR 1", FLAG GREECE, AT THE PORT OF PIRAEUS	19/09/2017			During the unloading operation of Ro- Pax "BLUE STAR 1", Flag Greece, at the port of Piraeus, Greece, one truck driver was pressed against the vehicle garage side steel construction by his own truck, which moved while the casualty was standing by its side. He was fatally injured.			

*An Interim Report is published during the investigation process, in case the final report is not ready within one year from the date of 32 the occurrence (par.2, art.16 of Law 4033/2011).



HBMCI's CASUALTY INVESTIGATION STATISTICS (Until 31-12-2017)





33

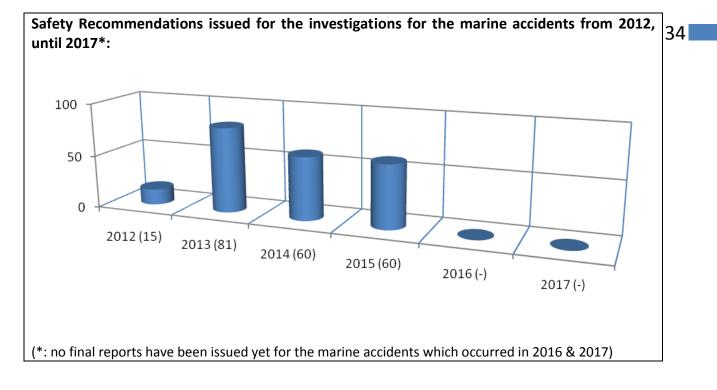


SAFETY RECOMMENDATIONS ISSUED

Safety Recommendations are issued to promulgate the lessons from accidents investigated by the HBMCI, aiming to improve the safety of life at sea and the avoidance of future accidents. The issue of a recommendation shall in no case create a presumption of blame or liability.

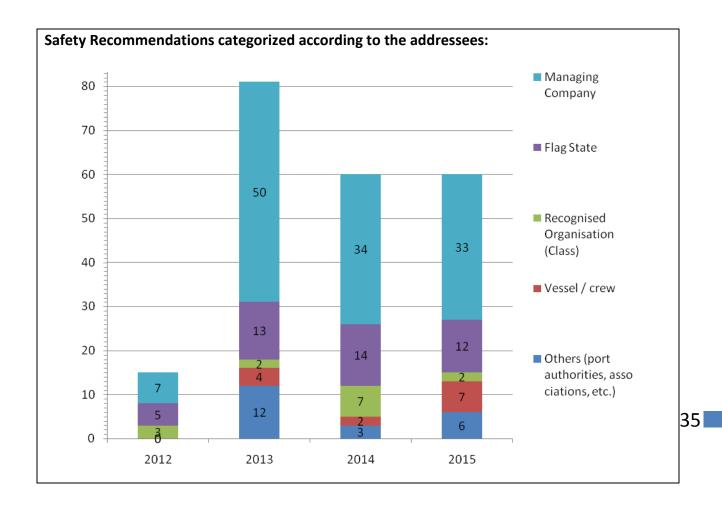
Following an investigation the HBMCI will, normally, make a number of Safety Recommendations. These will be contained within the published report but will also be addressed to the individuals or organizations concerned. Urgent Safety Recommendations may also be made in Safety Bulletins that can be published at any stage of an investigation.

The implementation of the recommendation is supervised by our Bureau according to the procedure provided by HBMCI's operation manual.



Below are shown the Safety Recommendations per year's investigations.





Edited by the Hellenic Bureau for Marine Casualties Investigation (HBMCI) Hellenic Bureau for Marine Casualties Investigation 150 Grigoriou Lambraki Str., Postal Code: 18518, Piraeus, Greece Tel.: +30 213 1371307 FAX: +30 213 1371269 E-mail: hbmci@yna.gov.gr Website: http://hbmci.gov.gr